Carol J. Boehlje 4317 Olive Ave Figure 1

Looking at the house from Olive Avenue

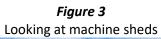


August 2024, T. Meyer

Figure 2
Looking at the grain bins




August 2024, T. Meyer





August 2024, T. Meyer

Figure 4Looking at South lot line marker



August 2024, T. Meyer



APPLICATION FOR CHANGE OF ZONE CERRO GORDO COUNTY, IOWA

Name and Mailing Address of Applicant(s):	
Carol J Boekije	
4317 Olive Ave	
ROCKWELL TA 5046	512-01.28
Applicant(s) are the: Owner(s) Contract P	urchaser(s) of the property described.
Present zoning district of described property is	Ai
Proposed zoning district for described property	A2.
Reasons for re-zoning:	
selling the acreage	
Name and Addresses of the owners of all proper the property proposed to be changed are as follow	ies lying within five hundred (500) feet of any part of vs:
Cody Blackdeer	
4628 DIVE Ave	
	9
. (

An official survey by a Registered Land Surveyor is attached.	
This property is developed and a plat, developed by a Registered Land Surveyor, is attached which shows the location of all buildings on the site along with all dimensions and distances.	
This property is undeveloped and a rough draft or schematic drawing of the area is attached.	
Other information is also attached which may be pertinent to this request.	
Filing fee attached. (\$200.00 – check made payable to Cerro Gordo County)	
I (We) understand that this application cannot be withdrawn from consideration by either the Planning & Zoning Commission or Board of Supervisors once notice has been given as required.	
I (We) understand that if this application is denied by the Board of Supervisors, then no new petition covering the same property and additional property can be filed or considered until one year has elapsed from the date of this filing.	
I (We) grant to the Planning & Zoning staff, members of the Planning & Zoning Commission and Board of Supervisors permission to enter onto the described property for review purposes.	
17-23-2024 Canal 3 Partition Owner's Signature)	
Owner's Signature	

INDEX LEGEND INDEX LEGENU
LOCATION
PARCEL 'A' BEING PART OF THE
SW 1/4 OF THE NW 1/4
SEC. 16-794N-R20W OF THE 5TH P.M.,
CERRO GORDO COUNTY, IOWA PROPRIETOR KENDALL D. BOEHLJE CAROL BOEHLJE SURVEY REQUESTED BY CAROL BOEHLJE SURVEYOR COMPANY
STARK SURVEYING INC.
1622 S. TAET AVE.
MASON CITY, IOWA, 50401
PHONE: 641-423-7947
RETURN TO:
BENJAMIN STARK
1622 S. TAET AVE.
MASON CITY, IOWA, 50401

Doc. #: 2024-3507

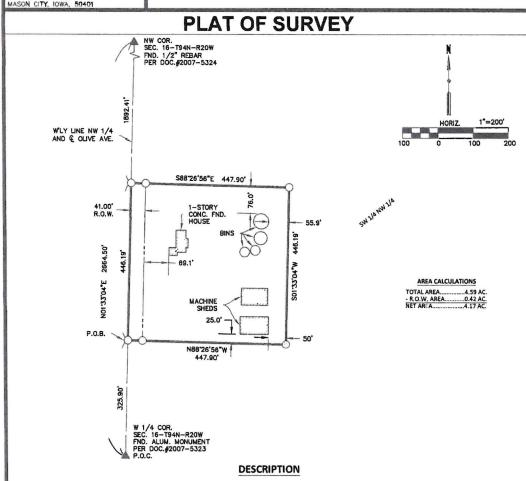
Type: ISUR Pages: 1

08/01/2024 08:15 AM R: \$5.00 - Tf: \$0.00 - M: \$1.00 - Tc: \$1 - N: \$0

Pymt: Check

AnnMarie Legler, Cerro Gordo County Recorder





A PARCEL OF LAND DESIGNATED AS PARCEL 'A' BEING PART OF THE SOUTHWEST QUARTER (SW 1/4) OF THE NORTHWEST QUARTER (NW 1/4) OF SECTION 16-T34N-R20W OF THE 5TH P.M. CERNO GORDO COUNTY, IOWA MORE PARTICULARLY DESCRIBED AS FOLLOWS: COMMENCING (P.O.C.)

AT THE WEST QUARTER CORNER (W 1/4 COR.) OF SAID SECTION SIXTEEN (16); THENCE ON AN IOWA ZONE TWO (2) REGIONAL COORDINATE

SYSTEM BEARING OF NO1'33'04"E 325.90 FEET ALONG THE WESTERLY LINE OF THE NORTHWEST QUARTER (NW 1/4) OF SAID SECTION SIXTEEN (16)

TO THE POINT OF BEGINNING (P.O.B.) OF THIS DESCRIPTION; THENCE CONTINUING ALONG SAID WESTERLY LINE NO1'33'04"E 446.19 FEET; THENCE

S88'26'56"E 447.90 FEET PERPENDICULAR TO SAID WESTERLY LINE; THENCE SO1'33'04"W 446.19 FEET PARALLEL WITH SAID WESTERLY LINE; THENCE N88°26'56"W 447.90 FEET PERPENDICULAR TO SAID WESTERLY LINE TO THE POINT OF BEGINNING (P.O.B.). SAID PARCEL 'A' CONTAINS 4.59 ACRES INCLUDING 0.42 ACRES IN PUBLIC ROAD RIGHT OF WAY (R.O.W.), AND IS SUBJECT TO ANY EASEMENTS WRITTEN OR OTHERWISE.

LEGEND

- △ SET SECTION CORNER AS NOTED (P.O.C.) POINT OF COMMENCEMENT
- 0 SET 1/2" REBAR 24" LONG YPC 23709 (P.O.B.) POINT OF BEGINNING
- FOUND PINCH PIPE MONUMENT UNLESS NOTED
- FOUND SECTION CORNER AS NOTED

CUT 'X' X

65 LOT NUMBER (0.00') RECORD MEASUREMENT SURVEYOR'S NOTES:
IGRCS ZONE 2 IS THE BASIS OF
BEARING FOR THE PURPOSE OF
THIS SURVEY.

OCUMENTS USED FOR THIS SURVEY CERTS: DOC. #2007-5324, DOC. #2007-5323 DEED: DOC. #9508093

DATE SURVEYED	7-15-24
SCALE:	AS SHOWN
PROJECT NO .:	24276
DRAWN BY:	BVS
CHECKED BY:	BVS
SHEET 1	of 1



I hereby certify that this land surveying document was prepared and the related survey work was performed by me or under my direct personal supervision and that I am a duly licensed Land Surveyor under the laws of the State, of lowa. sonal supervision or laws of the State

Benjamin Stark

7-22-24 Date

License number 23709

Sheets covered by this seal: 1

My license renewal date is December 31, 2025

STARK SURVEYING

